

County Buildings Wellington Square AYR KA7 1DR Tel No: 01292 612189

8 March 2022

To:- Councillors Connolly (Chair), I. Campbell, Cavana, Clark, Fitzsimmons, Kilpatrick, Mackay, McGinley and Toner.

Dear Councillor

SOUTH AYRSHIRE LOCAL REVIEW BODY

You are requested to participate in the above Panel to be held on <u>Tuesday, 15 March 2022 at 2.00 p.m</u>. for the purpose of considering the undernoted business. <u>Please note that a briefing/microphone test for all Panel Members will take place online at 1.40 p.m.</u>

This meeting will be conducted remotely. The meeting will be live-streamed and available to view at https://south-ayrshire.public-i.tv/

Yours sincerely

Catriona Caves
Head of Legal, Human Resources and Regulatory Services

BUSINESS

- 1. Declarations of Interest.
- 2. New Case for Review Planning permission in principle of erection of Storage shed at 1 Stairgillan House H730 from Council Boundary at Stair Bridge to B743 at Carngillan Cottages Tarbolton, Mauchline, South Ayrshire, KA5 5NN.

Application Summary

For more information on any of the items on this agenda, please telephone Committee Services on 01292 612189, at Wellington Square, Ayr or e-mail: localreviewbody@south-ayrshire.gov.uk www.south-ayrshire.gov.uk

Webcasting

Please note: this meeting may be filmed for live and subsequent broadcast via the Council's internet site. At the start of the meeting, the Chair will confirm if all or part of the meeting is being filmed.

You should be aware that the Council is a Data Controller under the Data Protection Act 2018. Data collected during this webcast will be retained in accordance with the Council's published policy, including, but not limited to, for the purpose of keeping historical records and making those records available via the Council's internet site.

Generally, the press and public will not be filmed. However, by entering the Council Meeting, you are consenting to being filmed and consenting to the use and storage of those images and sound recordings and any information pertaining to you contained in them for webcasting or training purposes and for the purpose of keeping historical records and making those records available to the public.

If you have any queries regarding this and, in particular, if you believe that use and/or storage of any particular information would cause, or be likely to cause, substantial damage or distress to any individual, please contact Committee.Services@south-ayrshire.gov.uk

Copyright

All webcast footage is the copyright of South Ayrshire Council. You are therefore not permitted to download footage nor upload it to another website nor take still photographs from this footage and distribute it without the written permission of South Ayrshire Council. Please be aware that video sharing websites require you to have the permission of the copyright owner in order to upload videos to their site.

SOUTH AYRSHIRE COUNCIL LOCAL REVIEW BODY NOTE of CURRENT POSITION

Site Address:	1 STAIRGILLAN HOUSE B730 FROM COUNCIL BOUNDARY AT STAIR BRIDGE TO B743 AT CARNGILLAN COTTAGES TARBOLTON MAUCHLINE SOUTH AYRSHIRE KA5 5NN
Application:	21/00682/APP ERECTION OF STORAGE SHED

Appointed Officer's Decision:	Refusal
Date Notice of Review Received:	29 th November 2021

Current Position:	New Case for Review	
Documentation:	The following documents in relation to the review are attached: Pages 1 to 4 – Report of Handling Pages 5 to 9 – Notice of Review and Supporting Information Pages 10 to 37 – Planning Application and Supporting Information Pages 38 to 39– Decision Notice	
New Material:	No	
Additional Material Any other Comments:	N/A	
Dated:	8th March 2022	

South Ayrshire Council

Place Directorate

Report of Handling of Planning Application

Application Determined under Delegated Powers where less than five objections have been received.

The Council's Scheme of Delegation can be viewed at http://www.south-ayrshire.gov.uk/committees/

Reference No:	21/00682/APP
Site Address:	1 Stairgillan House B730 From Council Boundary At Stair Bridge To B743 At Carngillan Cottages Tarbolton Mauchline South Ayrshire KA5 5NN
Proposal:	Erection of storage shed
Recommendation:	Refusal

REASON FOR REPORT

This report fulfils the requirements of Regulation 16, Schedule 2, paragraphs 3 (c) and 4 of The Town and Country Planning (Development Management Procedure) (Scotland) Regulations 2013. The application has been determined in accordance with the Council's Scheme of Delegation as well as the Procedures for the Handling of Planning Applications.

1. Site Description:

The application site is the rear curtilage of 1 Stairgillan House, B730, south of Tarbolton.

2. Planning History:

There is no relevant planning history in the assessment of the application.

3. Description of Proposal:

Planning permission is sought to erect a storage shed within the curtilage of the dwellinghouse. Details are contained within the submitted plans. A supporting statement accompanies the application submission and provides a rationale for the siting, scale and design of the proposed shed.

4. Consultations:

Ayrshire Roads Alliance offers no response.

5. Submitted Assessments/Reports:

In assessing and reporting on a planning application the Council is required to provide details of any report or assessment submitted as set out in Regulation 16, Schedule 2, para 4(c) (i) to (iv) of the Development Management Regulations. None.

6. <u>S75 Obligations:</u>

In assessing and reporting on a planning application the Council is required to provide a summary of the terms of any planning obligation entered into under Section 75 of the Town and Country Planning (Scotland) Act in relation to the grant of planning permission for the proposed development. None.

7. Scottish Ministers Directions:

In determining a planning application, the Council is required to provide details of any Direction made by Scottish Ministers under Regulation 30 (Directions requiring consultation), Regulation 31 (Directions

requiring information), Regulation 32 (Directions restricting the grant of planning permission) and Regulation 33 (Directions requiring consideration of condition) of The Town and Country Planning (Development Management Procedure)(Scotland) Regulations 2013, or under Regulation 50 (that development is EIA development) of the Town and Country Planning (Environmental Impact Assessment) (Scotland) Regulations 2017. None.

8. Representations:

No representations were received.

9. <u>Development Plan:</u>

Section 25 of the Town and Country Planning (Scotland) Act 1997 (as amended) indicates that in making any determination under the Planning Acts, regard is to be had to the development plan, the determination shall be made in accordance with the plan unless material considerations indicate otherwise.

The proposal has been considered against the Local Development Plan's Spatial Strategy and is in accordance with the strategy.

The following policies are relevant in the assessment of the application and can be viewed in full online at http://www.south-ayrshire.gov.uk/planning/local-development-plans/local-development-plans.aspx

LDP Policy: Sustainable Development; and

LDP Policy: Rural Housing.

The provisions of the Adopted South Ayrshire Local Plan must be read and applied as a whole, and as such, no single policy should be read in isolation. The application has been considered in this context.

The development proposal has been assessed against the above policies and is considered to contrary to the development plan, as outlined further, below.

The statutory Local Development Plan (LDP) for the area currently comprises the South Ayrshire Local Development Plan (adopted in September 2014) and its associated Supplementary Guidance, as well as the Town Centre and Retail Local Development Plan, adopted in 2017.

At a special meeting on 1 September, the Council considered representations on the Modified Proposed Replacement South Ayrshire Local Development Plan (MPLDP2), submitted in response to public consultation, and agreed (1) to submit the Plan, without further modification, to the Scottish Ministers for Examination; and (2) the Plan would be a material consideration in determining planning applications, with the weight accorded to it increasing as it progresses through the statutory process.

As MPLDP2 now represents the Council's settled position on the Development Plan it wishes to progress to adoption, it is a material consideration in the assessment of planning applications. However, it remains the subject of unresolved representations, which will be considered by the Scottish Government's Directorate of Planning and Environmental Appeals (DPEA), as part of the Examination process.

In considering development proposals, the Council may now apportion significant weight to those principles or policies of MPLDP2 which are not the subject of unresolved representations, but MPLDP2 is otherwise unlikely to be the determining factor in the determination of Planning Applications, remaining subordinate in status to the adopted LDP.

10. Other Relevant Policy Considerations (including Government Guidance):

Scottish Planning Policy (SPP) is a statement of Scottish Government policy on how nationally important land use matters should be addressed across the country and reflects Scottish Ministers' priorities for the operation of the planning system in Scotland. SPP contains Principal Policy on Sustainability which introduces a presumption in favour of development that contributes to sustainable development, but reinforces the statutory status of the development plan as the starting point for decision-making. Accordingly, SPP advocates the need for planning to direct the "right development to the right place". This approach is to be implemented by the spatial strategies within development plans and subsequent development management decisions.

Additionally, SPP has subject policies of relevance to the proposal including Promoting Rural Development which expects rural development to promote a pattern of development that is appropriate to the character of the particular area whilst protecting and enhancing environmental quality.

Given the above, it is considered that the proposed shed does not accord with the provisions of SPP on the basis that the proposal does not result in a pattern of development that is appropriate to the character of the particular rural area. This aspect is considered in further detail below.

South Ayrshire Council's Supplementary Guidance (SG) on Rural Housing indicates that detached garages should reflect the design and character of the dwellinghouse. The SG also indicates that ancillary buildings should be used to create a sense of enclosure, define space and built in a style with materials similar to the house. The proposed shed is located within the curtilage of the existing dwellinghouse and, by virtue of its scale, size and design is not considered to reflect the character of Stairgillan House.

11. Assessment (including other material considerations):

Due to current Government Guidance involving Covid-19 Pandemic and current working practices, a site visit was not carried out to the application site. However, the site has been assessed in terms of Google Maps, the applicant's site photographs and local knowledge of the case officer.

Planning permission is sought to erect a storage shed within the rear curtilage of 1 Stairgillan House, Tarbolton. Stairgillan House sits in a prominent locale immediately adjacent to B730 and B743, and is a converted waterhouse which comprises two semi-detached dwellinghouses. It is recognised that the locale comprises a small cluster of residential dwellinghouses within a rural setting.

The proposed storage shed, which is to be sited behind an existing garage, has a footprint of approximately 159m2 (10.6 metres in width and 15 metres in length) and reaches a height of approximately 5.7m. The finishing materials comprise polyester coated profiled steel cladding, precast wall panels and a roller garage door. The submitted supporting statement sets out the rationale for the siting of the proposed shed which is to house a large goods vehicle currently owned by the occupier of the property at 1 Stairgillan House.

While there are no objections to the principle of erecting an outbuilding within the curtilage of the application site, there are concerns that the proposed storage shed is not ancillary to the main dwelling which it serves, and is excessive for a domestic property within a rural setting. The footprint of the dwellinghouse is approximately 112m2, whereas the proposed storage shed equates to 159m2, which is greater than that of the dwellinghouse, and over 3 times the footprint of the existing garage sited within the rear curtilage. The shed's dimensions are more reflective of a commercial building and do not reflect the domestic outbuildings found within the locale. Due to the excessive scale of the proposed shed it is also considered to be unduly visually prominent, particularly when viewed from the B730 from Tarbolton.

Therefore, it is considered that the proposed storage shed is contrary to the provisions of the LDP Policies Sustainable Development, and Rural Housing, SPP and also the Council's 'Rural Housing' guidance, as the proposed shed considered excessive for a domestic ancillary outbuilding within the curtilage of a dwellinghouse within a rural setting.

On this basis, it is considered that the application is refused, as set out, below.

12. Recommendation:

It is recommended that the application is refused.

Reasons:

(1) That the proposed storage shed is contrary to LDP policies: Sustainable Development, Rural Housing, SPP and the Council's Planning Guidance on Rural Housing, as the development is considered to be excessive in its scale, design and massing in relation to its rural domestic setting and shall be visually prominent within the rural landscape.

Advisory Notes:

List of Plans Determined:

Drawing - Reference No (or Description): Refused E(--)01

Drawing - Reference No (or Description): Refused L(-)01

Drawing - Reference No (or Description): Refused L(--)02

Drawing - Reference No (or Description): Refused L(--)03

Drawing - Reference No (or Description): Refused L(--)04

Other - Reference No (or Description): Refused PLANNING STATEMENT

Reason for Decision (where approved):

Equalities Impact Assessment

An Equalities Impact Assessment is not required because the proposed development is not considered to give rise to any differential impacts on those with protected characteristics

Decision Agreed By:	Appointed Officer
Date:	19 August 2021



County Buildings Wellington Square Ayr KA7 1DR Tel: 01292 616 107 Email: planning.development@south-ayrshire.gov.uk

Applications cannot be validated until all the necessary documentation has been submitted and the required fee has been paid.

Thank you for completing this application form:

ONLINE REFERENCE

100432411-004

The online reference is the unique reference for your online form only. The Planning Authority will allocate an Application Number when your form is validated. Please quote this reference if you need to contact the planning Authority about this application.

your form is validated. Please quote this reference if you need to contact the planning Authority about this application.						
Applicant or Agent Details						
Are you an applicant or an agent? * (An agent is an architect, consultant or someone else acting on behalf of the applicant in connection with this application) Applicant Applicant						
Agent Details						
Please enter Agent details	S					
Company/Organisation:	any/Organisation: VE-TECH CONCRETE LTD					
Ref. Number:		You must enter a Bi	uilding Name or Number, or both: *			
First Name: *	JANEY	Building Name:	STRANDHEAD FARM			
Last Name: *	BAIRD	Building Number:				
Telephone Number: *	01292540525	Address 1 (Street): *	B730			
Extension Number:		Address 2:				
Mobile Number:		Town/City: *	TARBOLTON			
Fax Number:		Country: *	SCOTLAND			
		Postcode: *	KA5 5NP			
Email Address: *	jbaird@ve-tech.com					
Is the applicant an individual or an organisation/corporate entity? *						
☑ Individual ☐ Organisation/Corporate entity						

Applicant Details				
Please enter Applicant details				
Title:	Mr	You must enter a Bu	ilding Name or Number, or both: *	
Other Title:		Building Name:	1 STAIRGILLAN HOUSE	
First Name: *	JOHN	Building Number:		
Last Name: *	TEMPLETON	Address 1 (Street): *	B730	
Company/Organisation		Address 2:		
Telephone Number: *	07590046763	Town/City: *	TARBOLTON	
Extension Number:		Country: *	SCOTLAND	
Mobile Number:		Postcode: *	KA5 5NN	
Fax Number:				
Email Address: *	templeton3@btinternet.com			
Site Address	Details			
Planning Authority:	South Ayrshire Council			
Full postal address of th	e site (including postcode where available)	ı:		
Address 1:	1 STAIRGILLAN HOUSE			
Address 2:	TARBOLTON			
Address 3:				
Address 4:				
Address 5:				
Town/City/Settlement:	MAUCHLINE			
Post Code:	KA5 5NN			
Please identify/describe the location of the site or sites				
Northing	625711	Easting	243202	

Description of Proposal
Please provide a description of your proposal to which your review relates. The description should be the same as given in the application form, or as amended with the agreement of the planning authority: * (Max 500 characters)
PROPOSED SHED TO HOUSE LORRY
Type of Application
What type of application did you submit to the planning authority? *
Application for planning permission (including householder application but excluding application to work minerals). Application for planning permission in principle. Further application. Application for approval of matters specified in conditions.
What does your review relate to? *
Refusal Notice. Grant of permission with Conditions imposed. No decision reached within the prescribed period (two months after validation date or any agreed extension) – deemed refusal.
Statement of reasons for seeking review
You must state in full, why you are a seeking a review of the planning authority's decision (or failure to make a decision). Your statement must set out all matters you consider require to be taken into account in determining your review. If necessary this can be provided as a separate document in the 'Supporting Documents' section: * (Max 500 characters)
Note: you are unlikely to have a further opportunity to add to your statement of appeal at a later date, so it is essential that you produce all of the information you want the decision-maker to take into account.
You should not however raise any new matter which was not before the planning authority at the time it decided your application (or at the time expiry of the period of determination), unless you can demonstrate that the new matter could not have been raised before that time or that it not being raised before that time is a consequence of exceptional circumstances.
We are of the understanding that the proposed building meets the criteria set in the The Council's Supplementary Planning Guidance 'House Alterations and Extensions' as demonstrated on our e-mail to Planning dept. dated 16th August 2021 (submitted prior to decision being made). 3d sketch of site showing proposed building in relation to its surroundings was submitted along with email, to demonstrate that the scale, design and massing of the development is in keeping with its surroundings.
Have you raised any matters which were not before the appointed officer at the time the Determination on your application was made? *
If yes, you should explain in the box below, why you are raising the new matter, why it was not raised with the appointed officer before your application was determined and why you consider it should be considered in your review: * (Max 500 characters)

Please provide a list of all supporting documents, materials and evidence which you wish to to rely on in support of your review. You can attach these documents electronically later in the				
Planning justification statement				
Application Details				
Please provide the application reference no. given to you by your planning authority for your previous application.	21/00682/APP			
What date was the application submitted to the planning authority? *	22/06/2021			
What date was the decision issued by the planning authority? *	24/08/2021			
Review Procedure				
The Local Review Body will decide on the procedure to be used to determine your review an process require that further information or representations be made to enable them to determ required by one or a combination of procedures, such as: written submissions; the holding of inspecting the land which is the subject of the review case.	nine the review. Further	information may be		
Can this review continue to a conclusion, in your opinion, based on a review of the relevant in parties only, without any further procedures? For example, written submission, hearing sess of the parties only. Yes No		yourself and other		
In the event that the Local Review Body appointed to consider your application decides to ins	spect the site, in your op	oinion:		
Can the site be clearly seen from a road or public land? *	e site be clearly seen from a road or public land? *			
s it possible for the site to be accessed safely and without barriers to entry? *				
Checklist – Application for Notice of Review				
Please complete the following checklist to make sure you have provided all the necessary in to submit all this information may result in your appeal being deemed invalid.	nformation in support of	your appeal. Failure		
Have you provided the name and address of the applicant?. *	🛛 Yes 🗌 1	No		
Have you provided the date and reference number of the application which is the subject of treview? *	his 🛛 Yes 🗌 N	No		
If you are the agent, acting on behalf of the applicant, have you provided details of your nam and address and indicated whether any notice or correspondence required in connection with review should be sent to you or the applicant? *		No 🗌 N/A		
Have you provided a statement setting out your reasons for requiring a review and by what procedure (or combination of procedures) you wish the review to be conducted? *				
Note: You must state, in full, why you are seeking a review on your application. Your statemer require to be taken into account in determining your review. You may not have a further opport at a later date. It is therefore essential that you submit with your notice of review, all necessary on and wish the Local Review Body to consider as part of your review.	ortunity to add to your st ry information and evide	atement of review ence that you rely		
Please attach a copy of all documents, material and evidence which you intend to rely on (e.g. plans and Drawings) which are now the subject of this review *	⊠ Yes □ N	No		
Note: Where the review relates to a further application e.g. renewal of planning permission o	r modification variation	or removal of a		

Declare - Notice of Review

I/We the applicant/agent certify that this is an application for review on the grounds stated.

Declaration Name: Mrs JANEY BAIRD

Declaration Date: 05/11/2021



County Buildings Wellington Square Ayr KA7 1DR Tel: 01292 616 107 Email: planning.development@south-ayrshire.gov.uk

Applications cannot be validated until all the necessary documentation has been submitted and the required fee has been paid.

Thank you for completing this application form:

ONLINE REFERENCE

100432411-001

The online reference is the unique reference for your online form only. The Planning Authority will allocate an Application Number when your form is validated. Please quote this reference if you need to contact the planning Authority about this application.

Type of Application	
What is this application for? Please select one of the following: *	
Application for planning permission (including changes of use and surface mineral working). Application for planning permission in principle. Further application, (including renewal of planning permission, modification, variation or removal Application for Approval of Matters specified in conditions.	of a planning condition etc)
Description of Proposal	
Please describe the proposal including any change of use: * (Max 500 characters)	
PROPOSED SHED TO HOUSE LORRY	
Is this a temporary permission? *	☐ Yes ☒ No
If a change of use is to be included in the proposal has it already taken place? (Answer 'No' if there is no change of use.) *	☐ Yes ☒ No
Has the work already been started and/or completed? * No □ Yes – Started □ Yes - Completed	
No Lifes – Started Lifes - Completed	
Applicant or Agent Details	
Are you an applicant or an agent? * (An agent is an architect, consultant or someone else acting on behalf of the applicant in connection with this application)	☐ Applicant ☒ Agent

Page 1 of 8

Agent Details					
Please enter Agent details					
Company/Organisation:	VE TECH CONCRETE LTD				
Ref. Number:		You must enter a Building Name or Number, or both: *			
First Name: *	JANEY	Building Name:	STRANDHEAD FARM		
Last Name: *	BAIRD	Building Number:			
Telephone Number: *	01292540525	Address 1 (Street): *	B730		
Extension Number:		Address 2:			
Mobile Number:		Town/City: *	TARBOLTON		
Fax Number:		Country: *	SCOTLAND		
		Postcode: *	KA5 5NP		
Email Address: *	jbaird@ve-tech.com				
Is the applicant an individ	ual or an organisation/corporate entity? *				
Applicant Det	ails				
Please enter Applicant de	etails				
Title:	Mr	You must enter a Bo	uilding Name or Number, or both: *		
Other Title:		Building Name:	1 STAIRGILLAN HOUSE		
First Name: *	JOHN	Building Number:			
Last Name: *	TEMPLETON	Address 1 (Street): *	B730		
Company/Organisation		Address 2:			
Telephone Number: *		Town/City: *	TARBOLTON		
Extension Number:		Country: *	SCOTLAND		
Mobile Number:		Postcode: *	KA5 5NN		
Fax Number:					
Email Address: *					

Site Address	Details				
Planning Authority:	South Ayrshire Cour	ncil			
Full postal address of the	site (including postcode	where available)):		_
Address 1:	1 STAIRGILLAN HC	DUSE			
Address 2:	TARBOLTON				
Address 3:					
Address 4:					
Address 5:					
Town/City/Settlement:	MAUCHLINE				
Post Code:	KA5 5NN				
Please identify/describe the	ne location of the site or	sites			
Northing	625711		Easting		243202
Pre-Application	n Discussion	n			
Have you discussed your	proposal with the planni	ing authority? *			☐ Yes ☒ No
Site Area					
Please state the site area	:	2048.00			
Please state the measure	Please state the measurement type used: Hectares (ha) Square Metres (sq.m)				
Existing Use					
Please describe the current or most recent use: * (Max 500 characters)					
Yard / garden area					
Access and Parking					
Are you proposing a new altered vehicle access to or from a public road? *					
If Yes please describe and you propose to make. You	d show on your drawings u should also show exist	s the position of ing footpaths an	any existing. Altered d note if there will be	or new any im	access points, highlighting the changes pact on these.

Are you proposing any change to public paths, public rights of way or affecting any public right of acce	ss? * Yes X No
If Yes please show on your drawings the position of any affected areas highlighting the changes you p arrangements for continuing or alternative public access.	ropose to make, including
How many vehicle parking spaces (garaging and open parking) currently exist on the application Site?	4
How many vehicle parking spaces (garaging and open parking) do you propose on the site (i.e. the Total of existing and any new spaces or a reduced number of spaces)? *	4
Please show on your drawings the position of existing and proposed parking spaces and identify if the types of vehicles (e.g. parking for disabled people, coaches, HGV vehicles, cycles spaces).	se are for the use of particular
Water Supply and Drainage Arrangements	
Will your proposal require new or altered water supply or drainage arrangements? *	☐ Yes ☒ No
Do your proposals make provision for sustainable drainage of surface water?? * (e.g. SUDS arrangements) *	☐ Yes ☒ No
Note:-	
Please include details of SUDS arrangements on your plans	
Selecting 'No' to the above question means that you could be in breach of Environmental legislation.	
Are you proposing to connect to the public water supply network? *	
│	
☑ No connection required	
If No, using a private water supply, please show on plans the supply and all works needed to provide i	t (on or off site).
Assessment of Flood Risk	
Is the site within an area of known risk of flooding? *	Yes 🛛 No 🗌 Don't Know
If the site is within an area of known risk of flooding you may need to submit a Flood Risk Assessment determined. You may wish to contact your Planning Authority or SEPA for advice on what information	
Do you think your proposal may increase the flood risk elsewhere? *	Yes No Don't Know
Trees	
Are there any trees on or adjacent to the application site? *	☐ Yes ☒ No
If Yes, please mark on your drawings any trees, known protected trees and their canopy spread close any are to be cut back or felled.	to the proposal site and indicate if
Waste Storage and Collection	
Do the plans incorporate areas to store and aid the collection of waste (including recycling)? *	☐ Yes ☒ No

If Yes or No, please provide	further details: * (Max 500 charac	cters)	
PROPOSAL TO HOUSE L	.ORRY - NO REFUSE / RECYCL	ING STORAGE FACILITIES REQUIR	RED
Residential Uni	its Including Conv	rersion	
Does your proposal include	new or additional houses and/or f	flats? *	☐ Yes ☒ No
All Types of No	n Housing Develo	ppment – Proposed I	New Floorspace
Does your proposal alter or o	create non-residential floorspace?	?*	ĭ Yes □ No
All Types of No Details	n Housing Develo	ppment – Proposed I	New Floorspace
	orinciple applications, if you are ur nd provide a fuller explanation in	naware of the exact proposed floorspa the 'Don't Know' text box below.	ce dimensions please provide an
Please state the use type an	nd proposed floorspace (or numbe	er of rooms if you are proposing a hote	el or residential institution): *
Not in a Use Class			
Gross (proposed) floorspace Rooms (If class 7, 8 or 8a): *	e (In square meters, sq.m) or num	ber of new (additional)	159
If Class 1, please give detail	s of internal floorspace:	1	
Net trading spaces:		Non-trading space:	
Total:			
If Class 'Not in a use class' of	or 'Don't know' is selected, please	e give more details: (Max 500 characte	ers)
PROPOSED SHED TO He	OUSE LORRY		
Schedule 3 Dev	•	nedule 3 of the Town and Country	☐ Yes ☐ No ☒ Don't Know
• •	nagement Procedure (Scotland) R		☐ Yes ☐ NO ☑ DOILL KNOW
	behalf but will charge you a fee. I	a newspaper circulating in the area of Please check the planning authority's	
If you are unsure whether you notes before contacting your		velopment listed in Schedule 3, pleas	e check the Help Text and Guidance
Planning Service	ce Employee/Elec	ted Member Interest	
Is the applicant, or the applicant elected member of the plant		ember of staff within the planning servi	ice or an Yes 🗵 No

Certificate	es and Notices			
CERTIFICATE AND NOTICE UNDER REGULATION 15 – TOWN AND COUNTRY PLANNING (DEVELOPMENT MANAGEMENT PROCEDURE) (SCOTLAND) REGULATION 2013				
	One Certificate must be completed and submitted along with the application form. This is most usually Certificate A, Form 1, Certificate B, Certificate C or Certificate E.			
Are you/the applica	ant the sole owner of ALL the land? *	X Yes □ No		
Is any of the land p	part of an agricultural holding? *	☐ Yes ☒ No		
Certificate	Required			
The following Land	Ownership Certificate is required to complete this section of the proposal:			
Certificate A				
Land Ov	wnership Certificate			
Certificate and Not Regulations 2013	cice under Regulation 15 of the Town and Country Planning (Development Management Proc	cedure) (Scotland)		
Certificate A				
I hereby certify tha	t –			
(1) - No person other than myself/the applicant was an owner (Any person who, in respect of any part of the land, is the owner or is the lessee under a lease thereof of which not less than 7 years remain unexpired.) of any part of the land to which the application relates at the beginning of the period of 21 days ending with the date of the accompanying application.				
(2) - None of the la	and to which the application relates constitutes or forms part of an agricultural holding			
Signed:	JANEY BAIRD			
On behalf of:	Mr JOHN TEMPLETON			
Date:	22/06/2021			
	▼ Please tick here to certify this Certificate. *			
Checklist	 Application for Planning Permission 			
Town and Country	Planning (Scotland) Act 1997			
The Town and Cou	The Town and Country Planning (Development Management Procedure) (Scotland) Regulations 2013			
Please take a few moments to complete the following checklist in order to ensure that you have provided all the necessary information in support of your application. Failure to submit sufficient information with your application may result in your application being deemed invalid. The planning authority will not start processing your application until it is valid.				
a) If this is a further application where there is a variation of conditions attached to a previous consent, have you provided a statement to				
that effect? * Yes No No Not applicable to this application				
b) If this is an application for planning permission or planning permission in principal where there is a crown interest in the land, have you provided a statement to that effect? * Yes No Not applicable to this application				
development belor you provided a Pre	ication for planning permission, planning permission in principle or a further application and the categories of national or major development (other than one under Section 42 of e-Application Consultation Report? * ☑ Not applicable to this application			

Town and Country Planning (Scotland) Act 1997		
The Town and Country Planning (Development Management Procedure) (Scotland) Regulations 2013		
d) If this is an application for planning permission and the application relates to development belonging to the categories of national or major developments and you do not benefit from exemption under Regulation 13 of The Town and Country Planning (Development Management Procedure) (Scotland) Regulations 2013, have you provided a Design and Access Statement? * Yes No Not applicable to this application		
e) If this is an application for planning permission and relates to development belonging to the category of loca to regulation 13. (2) and (3) of the Development Management Procedure (Scotland) Regulations 2013) have yo		
f) If your application relates to installation of an antenna to be employed in an electronic communication network ICNIRP Declaration? * Yes No Not applicable to this application	rk, have you provided an	
g) If this is an application for planning permission, planning permission in principle, an application for approval conditions or an application for mineral development, have you provided any other plans or drawings as neces		
 X Site Layout Plan or Block plan. X Elevations. X Floor plans. X Cross sections. X Roof plan. Master Plan/Framework Plan. Landscape plan. X Photographs and/or photomontages. Other. 		
If Other, please specify: * (Max 500 characters)		
Provide copies of the following documents if applicable:		
A copy of an Environmental Statement. * A Design Statement or Design and Access Statement. * A Flood Risk Assessment. * A Drainage Impact Assessment (including proposals for Sustainable Drainage Systems). * Drainage/SUDS layout. * A Transport Assessment or Travel Plan Contaminated Land Assessment. * Habitat Survey. * A Processing Agreement. * Other Statements (please specify). (Max 500 characters)	Yes N/A	

Declare – For Application to Planning Authority

I, the applicant/agent certify that this is an application to the planning authority as described in this form. The accompanying Plans/drawings and additional information are provided as a part of this application.

Declaration Name: Mrs JANEY BAIRD

Declaration Date: 22/06/2021

Payment Details

Created: 22/06/2021 15:08

SOUTH AYRSHIRE COUNCIL

Refused under the Town and Country Planning (Scotland) Act, 1997 (As Amended), subject to reasons specified in the notification of this decision by South Ayrshire.

Planning Statement

Proposal:

Erection of New Shed to House Lorry

Site address:

1 Stairgillan House, Tarbolton, KA5 5NN

Applicant:

John Templeton 1 Stairgillan House, Tarbolton, KA5 5NN

Date:

22.06.21

Introduction

This Statement has been prepared for John Templeton, of 1 Stairgillan House, Tarbolton, KA5 5NN to illustrate the process that has led to the development proposal, justification for the proposal, and its planned method of operation.

Background Information

1 Stairgillan consists of dwelling house for Linda and John Templeton and operating centre for their haulage company.

Operator Licence Nr. OM0030850.

- Refer to Appendix A for Vehicle Operator License.
- Refer to Appendix B for photographs of existing site.

Applicant currently owns:

- 2 nr LGV's (Large goods vehicles)
- 1 nr trailer
- 1 nr cement tanker

1 nr LGV is parked outside 1 Stairgillan House. The remaining vehicles are based at Strandhead Farm, Tarbolton.

Proposal

The proposal is for a new shed to securely house 1 nr LGV which is currently parked outside within curtilage of site.

Proposed siting

The proposed building has been positioned at rear of curtilage behind existing garage and dwelling house to reduce impact of building from main road.

Appendix A Vehicle Operators License

JOHN TEMPLETON & LINDA JANET TEMPLETON

Licence details (OM0030850)

Business type	Partnership	
Trading names	LATRANSPORT (AYRSHIRE)	
Partners	LINDAJANETTEMPLETON	
	JOHN TEMPLETON	
Licence type	Standard National	
Licence status	Valid	
Continuation date	31 May 2022	
Traffic area	Scotland	

Contact details

Address

1 STAIRGILLAN HOUSE, TARBOLTON, MAUCHLINE, KA5

5NN, GB

Operating centres

Operating centre	Vehicles	Trailers
STRANDHEAD FARM, TARBOLTON, MAUCHLINE, KA5 5NP, GB	3	3
1 STAIRGILLAN HOUSE, TARBOLTON, MAUCHLINE, KA5 5NN, GB	1	0

Transport Managers


Name

LINDA JANET TEMPLETON

Related operator licences

There are no related licences

Appendix B Photographs of Existing Site









Planning Statement

Proposal:

Erection of New Shed to House Lorry

Site address:

1 Stairgillan House, Tarbolton, KA5 5NN

Applicant:

John Templeton 1 Stairgillan House, Tarbolton, KA5 5NN

Date:

22.06.21

Revised 29.10.21

Introduction

This Statement has been prepared for John Templeton, of 1 Stairgillan House, Tarbolton, KA5 5NN to illustrate the process that has led to the development proposal, justification for the proposal, and its planned method of operation.

Background Information

1 Stairgillan consists of dwelling house for Linda and John Templeton and operating centre for their haulage company.

Operator Licence Nr. OM0030850.

- Refer to Appendix A for Vehicle Operator License.
- Refer to Appendix B for photographs of existing site.

Applicant currently owns:

- 2 nr LGV's (Large goods vehicles)
- 1 nr trailer
- 1 nr cement tanker

1 nr LGV is parked outside 1 Stairgillan House. The remaining vehicles are based at Strandhead Farm, Tarbolton.

Existing Building / Dwelling Houses adjacent

The existing building was formerly Tarbolton Water House and converted into 2 nr dwellings in 2006. Due to its former use and height, the dwellings are formed over 3 floors with a height of 8.5m from ground to ridge.

Proposal

The proposal is for a new shed to securely house 1 nr LGV which is currently parked outside within curtilage of site.

Proposed siting / scale / design

3d sketch of site showing proposed building in relation to its surroundings shown on Appendix 1 along photographs from adjacent roads shown on Appendix 2 to demonstrate the following:

- The proposed building has been positioned at rear of curtilage behind existing garage and dwelling house to reduce impact of building from main road.
- Scale of proposed building is considerably smaller than adjacent dwellings (2.74m lower) and respects its neighbouring buildings.
- Careful consideration has been given to the siting of the proposed building in relation to existing dwelling house and garage. By positioning the new building to the rear of the site and behind the existing garage it significantly reduces the overall visual impact of the building.
- The existing mature trees behind the site ensures the proposed building is 'grounded' into its surroundings from all adjacent roads (B730 and B744).
- When approaching site, proposed building is primarily concealed by the existing dwellings and mature trees adjacent.

Although majority of proposed front elevation is obstructed by existing garage, this elevation could be rendered in keeping with existing buildings adjacent.

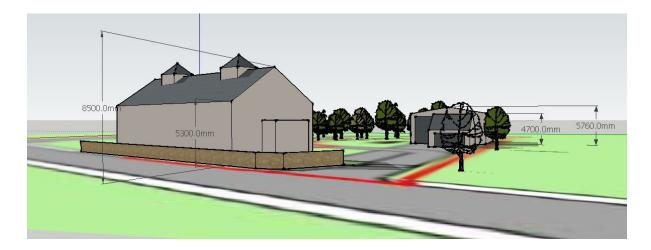
Conclusion

Our client has discussed new building with his neighbours and they are all fully supportive of the proposal.

Our clients lorry is currently parked within the site curtilage and we are of the understanding that the proposed building has been sited and designed to perform its intended function i.e. to house lorry securely and the scale, design and massing of the proposed building is in keeping with its surroundings.

We are of the understanding that the proposed building meets the criteria set in The Council's Supplementary Planning Guidance 'House Alterations and Extensions'.

Appendix 1 - 3d Image of proposed building in relation to its surroundings



Appendix 2 – Photographs from adjacent roads



Photograph approaching site from B743



Photograph approaching site from B743



Photograph approaching site from B730



Photograph approaching site from B730

steel roof cladding or equal and approved Anti condensation internal finish Roof Cladding: Steadmans AS35 0.7mm Polyester coated profiled External Colour : Anthracite Grey Roof lights: 0.9m high precast wall panels by Atlas or similar, full height blockwork wall adjacent to boundary Clean roof water drainage to be existing surface water Surface Water Drainage:

Colour: Anthracite Grey Rainwater goods Steadmans or equal and approved Rooflights to match roof sheeting profile by Trimline gutter

Cladding:

PVC downpipes by Marley or similar

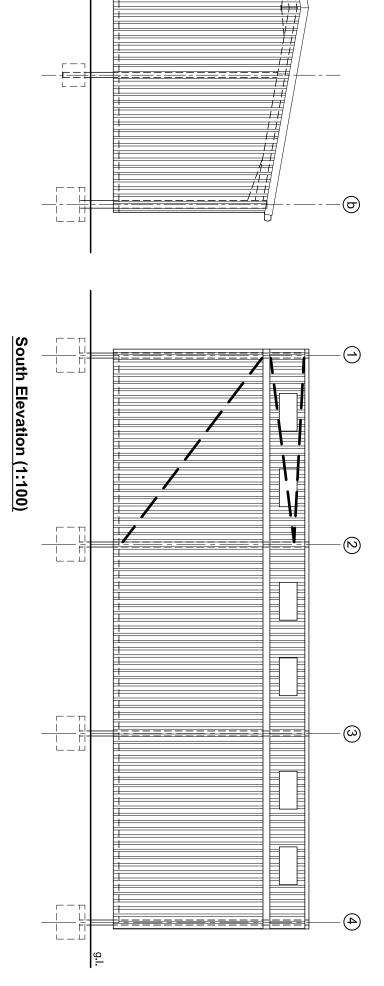
(a)

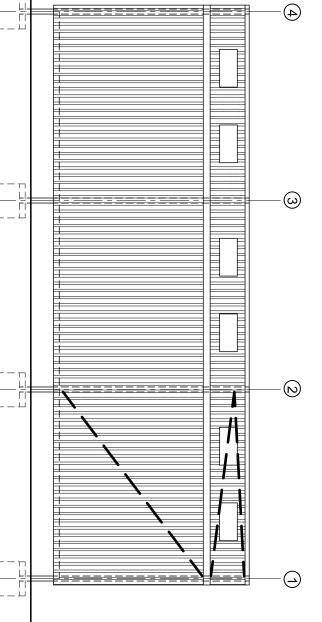
Steadmans AS24 profiled polyester coated cladding or equal and approved Colour: Anthracite Grey

Foul Drainage:

No foul drainage required

Diagonal roof bracing and eaves bracing 88.9 x 3.2 chs shown thus:





VE-TECH CONCRETE LTD ARCHITECTURAL SERVICES

Strandhead Farm, Tarbolton, KA5 5NP Tel: 01292 540525

Do not scale this drawing, use figured dimensions only, check dimensions on site, report any discrepancies to the client before proceeding

client / project

J. Templeton

East Elevation (1:100)

(b)

(a)

Proposed garage to house Lorry 1 Stairgillan House, Tarbolton, KA5 5NN

job no.	Elevations	drawing
on gwb.		
date		

revision nr / date / description	1:100	scale
₃ / description	J. Baird	drawn by
		rev.

n/a

dwg no. L(--)02

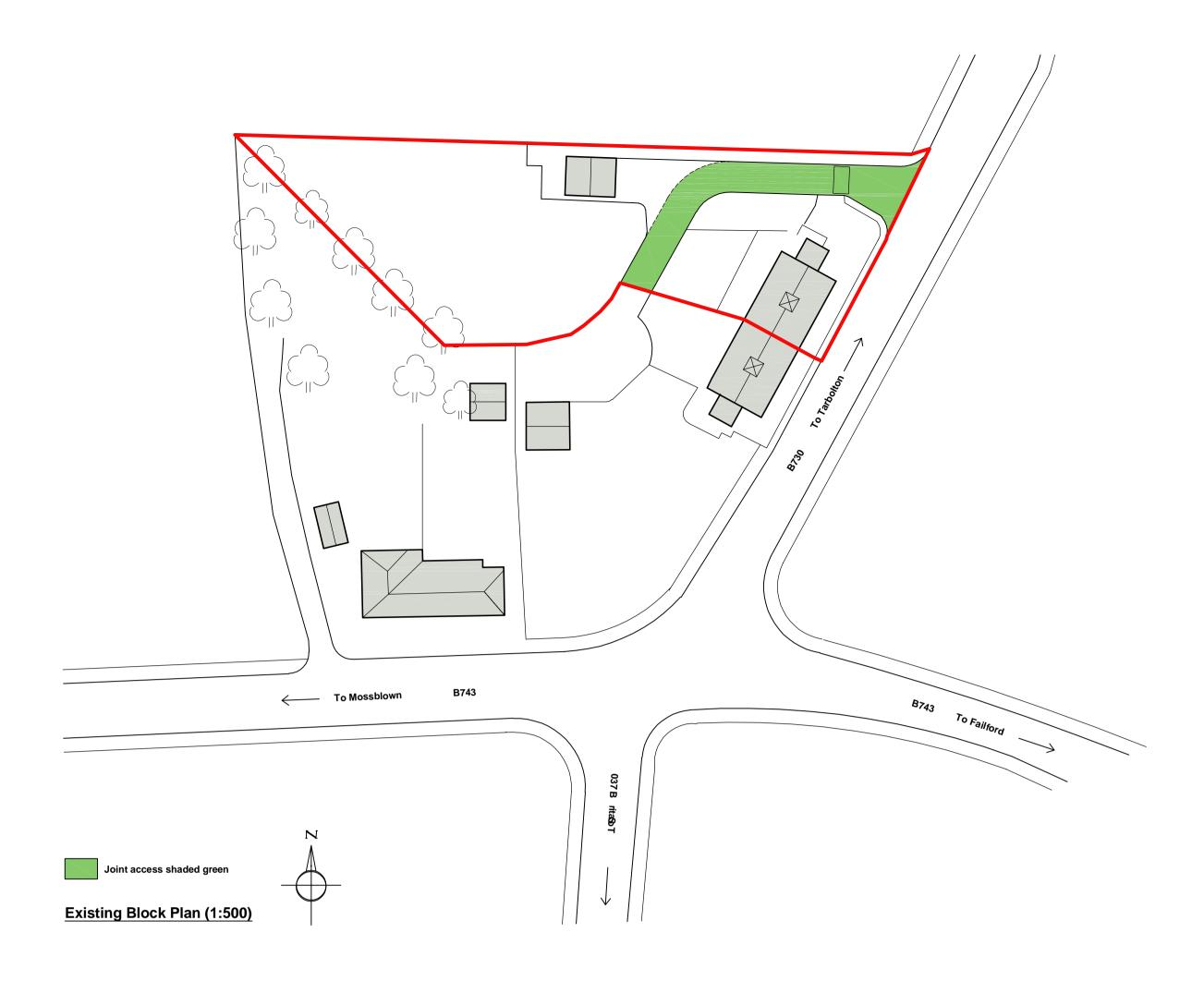
date June '21

revisio

PLANNING & BUILDING WARRANT ISSUE

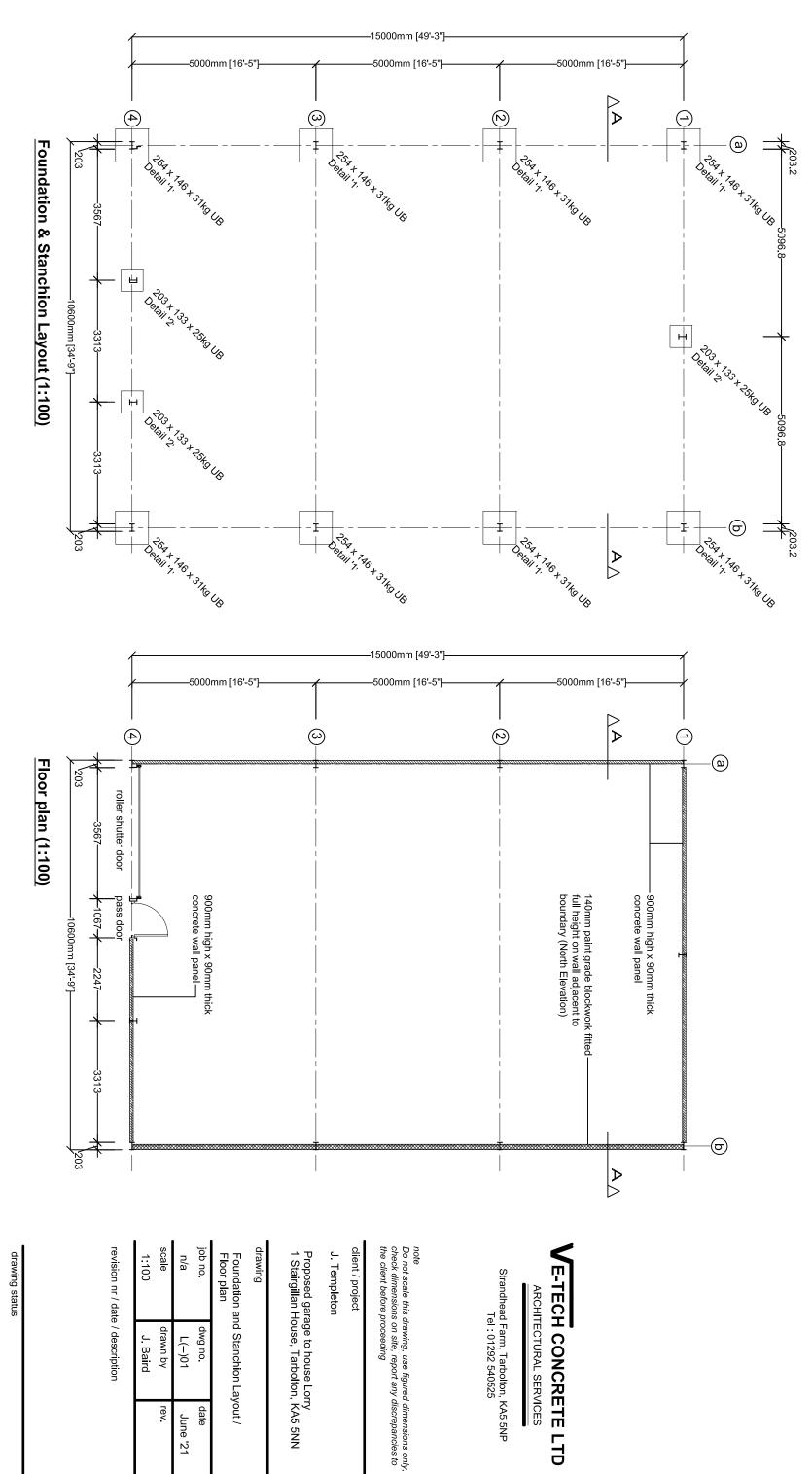
West Elevation (1:100)

North Elevation (1:100)



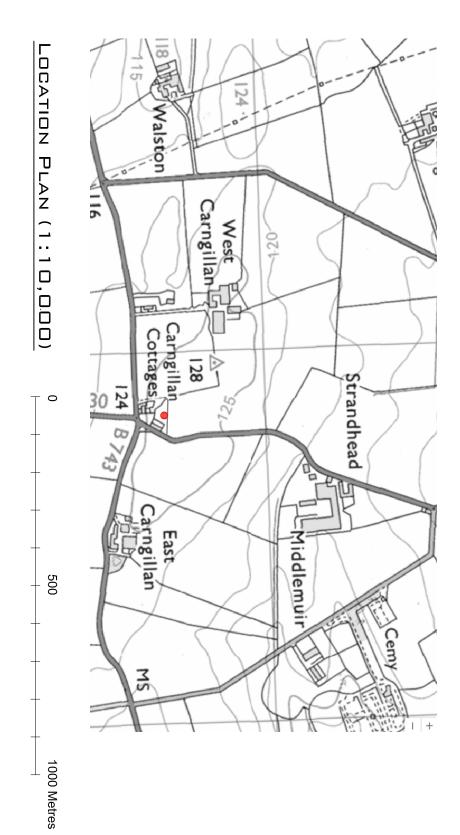


30



31

PLANNING & BUILDING WARRANT ISSUE



ARCHITECTURAL SERVICES

Strandhead Farm, Tarbolton, KA5 5NP Tel : 01292 540525

note
Do not scale this drawing, use figured dimensions only, check dimensions on site, report any discrepancies to the client before proceeding

32

client / project

J. Templeton

Proposed garage to house Lorry 1 Stairgillan House, Tarbolton, KA5 5NN

drawing

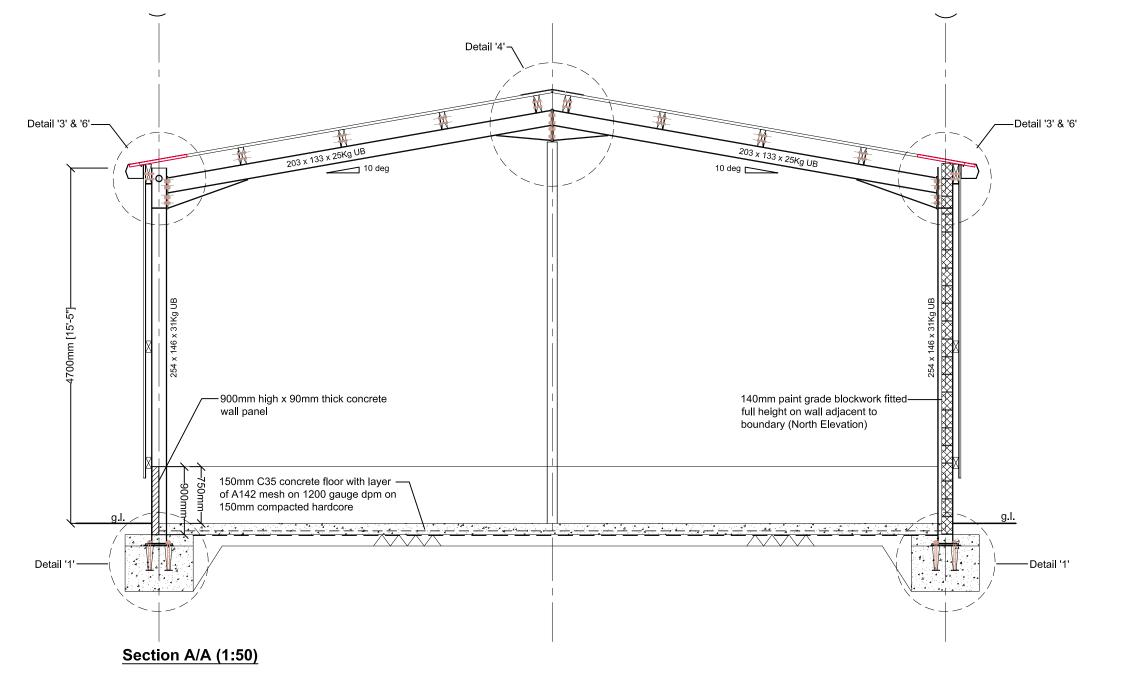
Location Plan

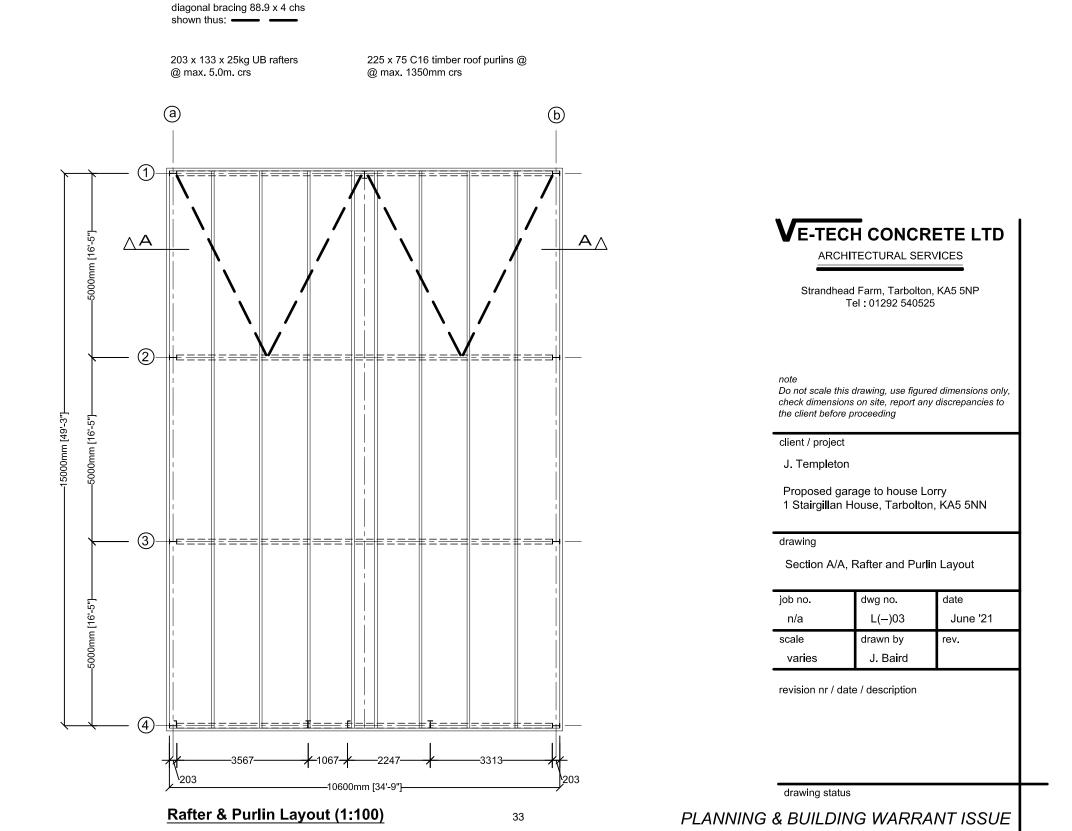
job no. dwg no. date
n/a E(--)01 June '21
scale drawn by rev.
1:100 J. Baird

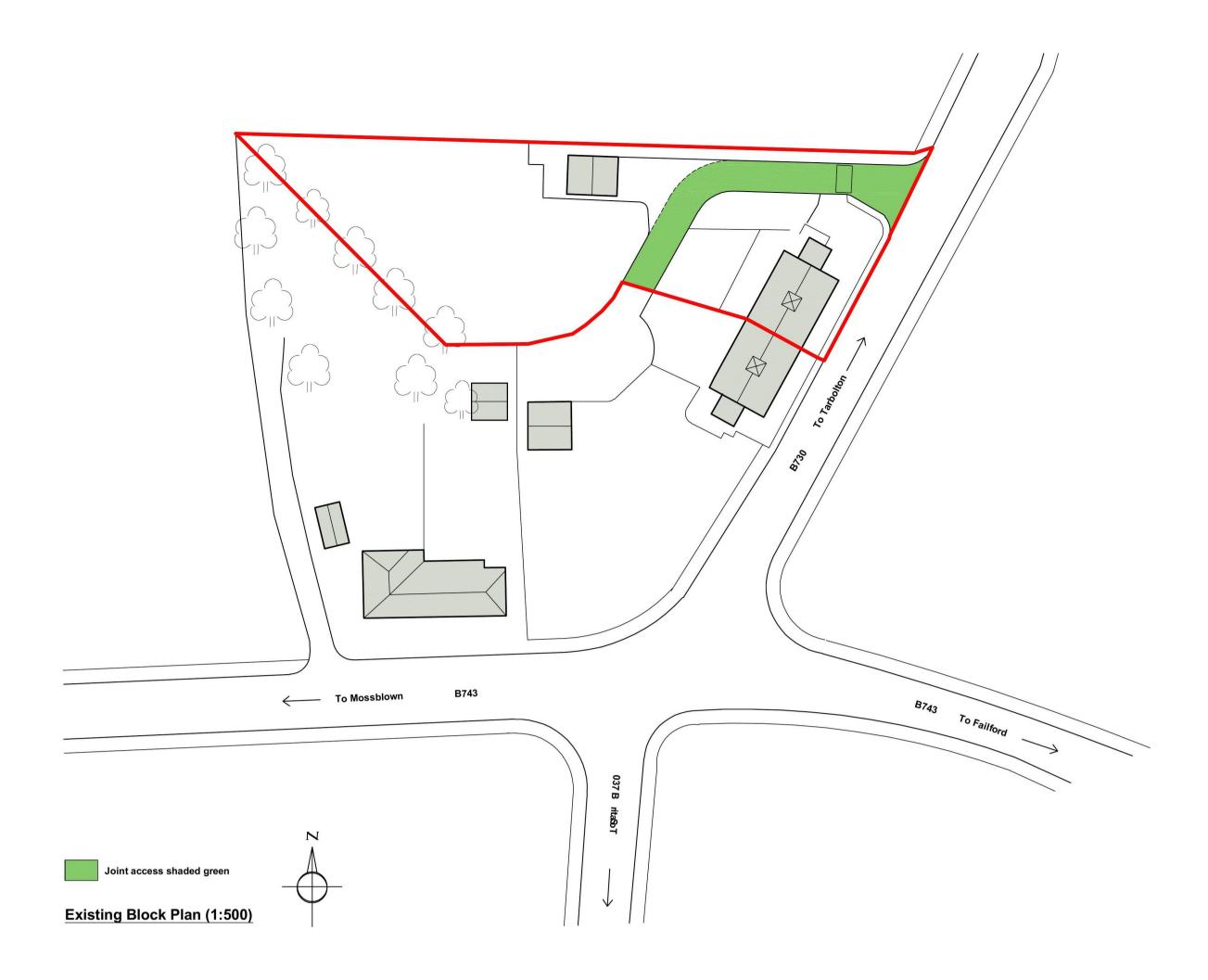
revision nr / date / description

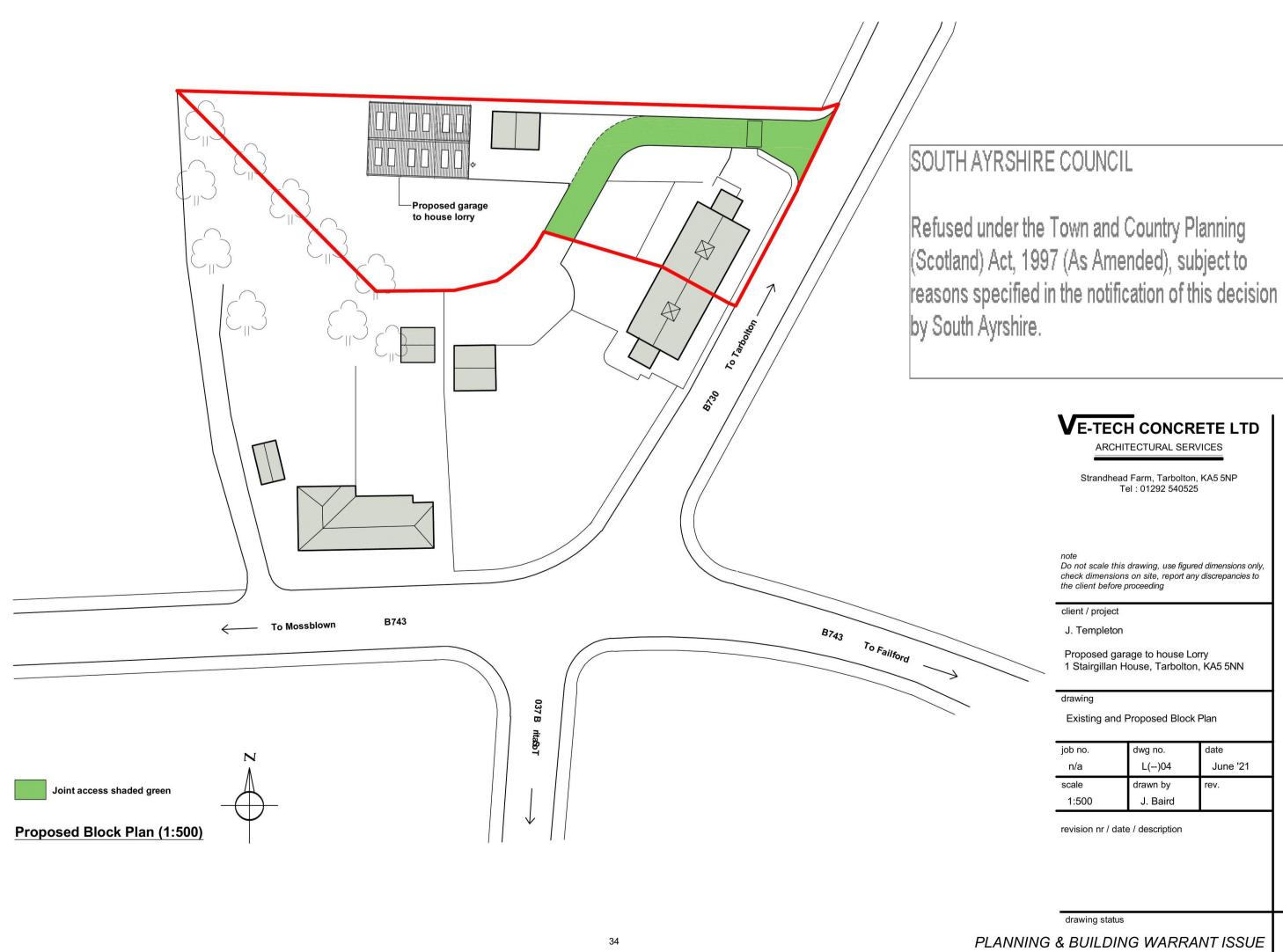
drawing status

PLANNING & BUILDING WARRANT ISSUE



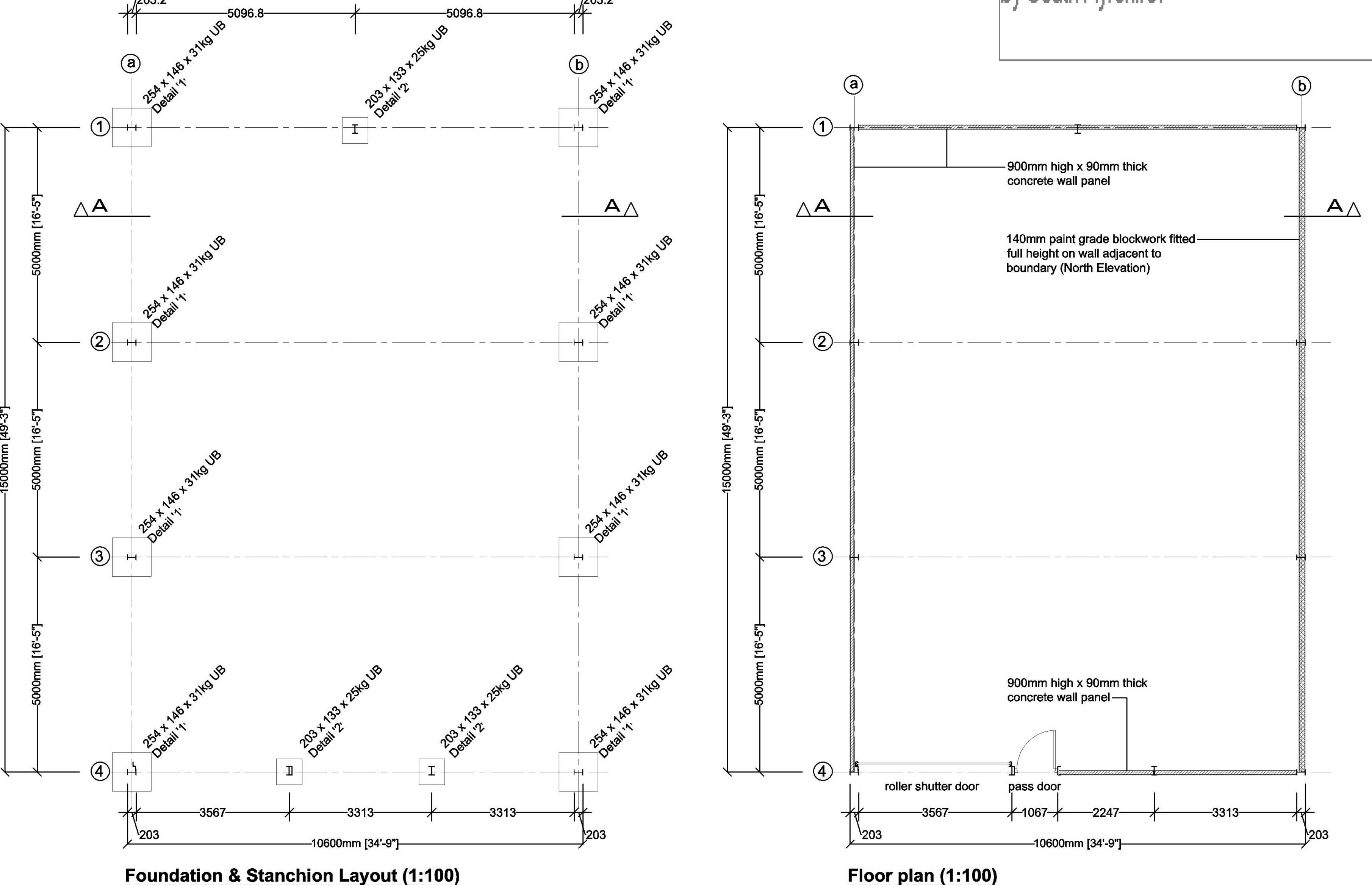






SOUTH AYRSHIRE COUNCIL

Refused under the Town and Country Planning (Scotland) Act, 1997 (As Amended), subject to reasons specified in the notification of this decision by South Ayrshire.



VE-TECH CONCRETE LTD

ARCHITECTURAL SERVICES

Strandhead Farm, Tarbolton, KA5 5NP Tel: 01292 540525

note

Do not scale this drawing, use figured dimensions only, check dimensions on site, report any discrepancies to the client before proceeding

client / project

J. Templeton

Proposed garage to house Lorry

1 Stairgillan House, Tarbolton, KA5 5NN

drawing

Foundation and Stanchion Layout / Floor plan

job no.	dwg no.	date
n/a	L()01	June '21
scale	drawn by	rev.
1:100	J. Baird	

revision nr / date / description

drawing status

Roof Cladding:

Steadmans AS35 0.7mm Polyester coated profiled steel roof cladding or equal and approved Anti condensation internal finish External Colour: Anthracite Grey

Roof lights:

Rooflights to match roof sheeting profile by Steadmans or equal and approved

Rainwater goods:

Trimline gutter
Colour : Anthracite Grey
PVC downpipes by Marley or similar

Cladding:

Steadmans AS24 profiled polyester coated cladding or equal and approved

Colour : Anthracite Grey

Walls:

0.9m high precast wall panels by Atlas or similar, full height blockwork wall adjacent to boundary

Surface Water Drainage:

Clean roof water drainage to be existing surface water

Foul Drainage:

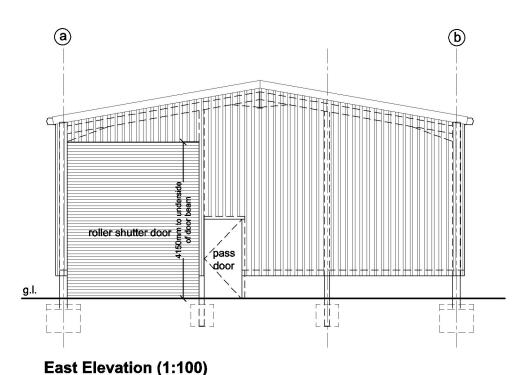
No foul drainage required

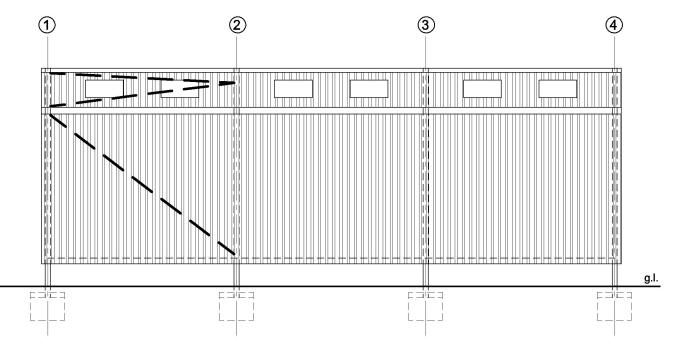
Bracing:

Diagonal roof bracing and eaves bracing 88.9 x 3.2 chs shown thus:

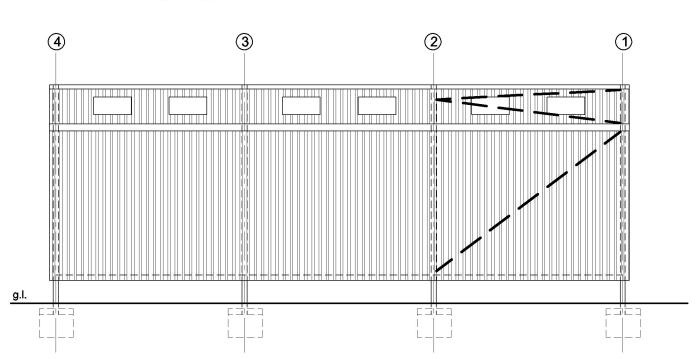
SOUTH AYRSHIRE COUNCIL

Refused under the Town and Country Planning (Scotland) Act, 1997 (As Amended), subject to reasons specified in the notification of this decision by South Ayrshire.





South Elevation (1:100)



VE-TECH CONCRETE LTD

ARCHITECTURAL SERVICES

Strandhead Farm, Tarbolton, KA5 5NP Tel: 01292 540525

note

Do not scale this drawing, use figured dimensions only, check dimensions on site, report any discrepancies to the client before proceeding

client / project

J. Templeton

Proposed garage to house Lorry
1 Stairgillan House, Tarbolton, KA5 5NN

drawing

Elevations

job no.	dwg no.	date
n/a	L()02	June '21
scale	drawn by	rev.
1:100	J. Baird	

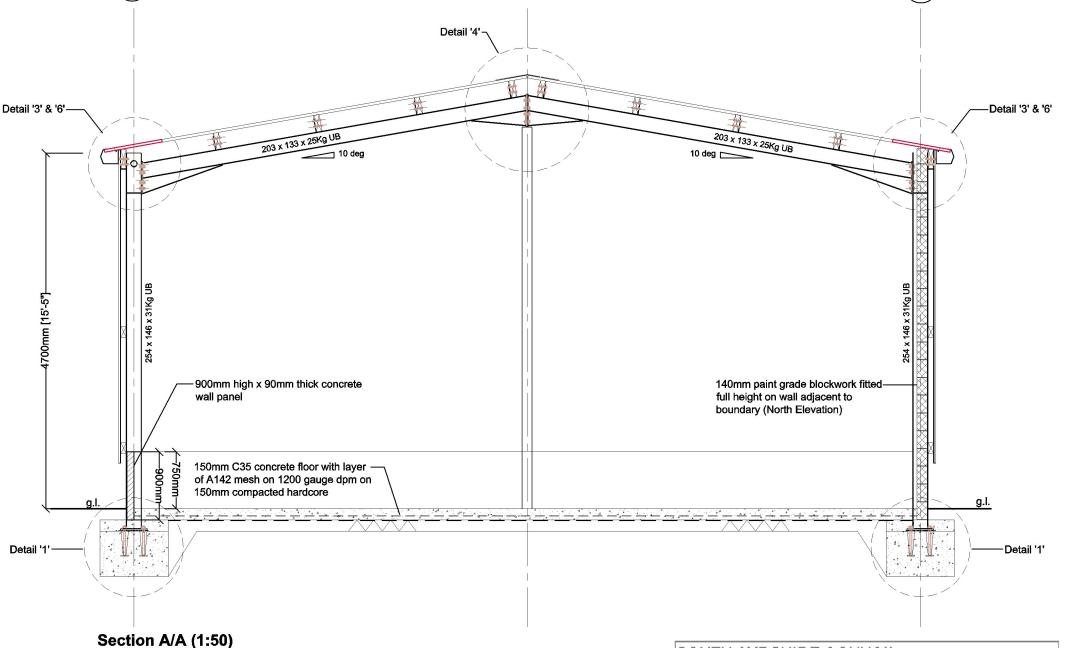
revision nr / date / description

drawing status

PLANNING & BUILDING WARRANT ISSUE

West Elevation (1:100)

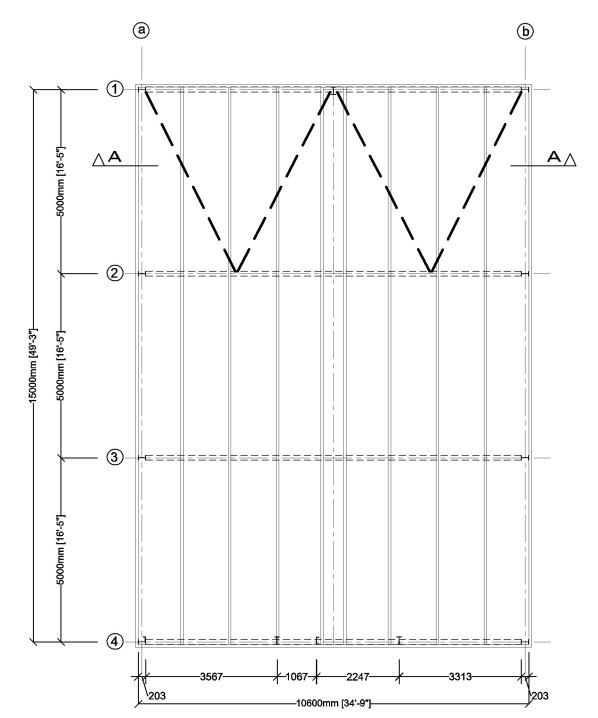
North Elevation (1:100) ³⁶



diagonal bracing 88.9 x 4 chs shown thus:

203 x 133 x 25kg UB rafters @ max. 5.0m. crs 225 x 75 C16 timber roof purlins @ @ max. 1350mm crs

37



Rafter & Purlin Layout (1:100)

SOUTH AYRSHIRE COUNCIL

Refused under the Town and Country Planning (Scotland) Act, 1997 (As Amended), subject to reasons specified in the notification of this decision by South Ayrshire.

VE-TECH CONCRETE LTD

ARCHITECTURAL SERVICES

Strandhead Farm, Tarbolton, KA5 5NP Tel: 01292 540525

note

Do not scale this drawing, use figured dimensions only, check dimensions on site, report any discrepancies to the client before proceeding

client / project

J. Templeton

Proposed garage to house Lorry 1 Stairgillan House, Tarbolton, KA5 5NN

drawing

Section A/A, Rafter and Purlin Layout

job no.	dwg no.	date
n/a	L()03	June '21
scale	drawn by	rev.
varies	J. Baird	

revision nr / date / description

drawing status

PLANNING & BUILDING WARRANT ISSUE

LOCAL DEVELOPMENT

REFUSAL OF APPLICATION FOR PLANNING PERMISSION (Delegated)

Ref No: 21/00682/APP

SOUTH AYRSHIRE COUNCIL

TOWN AND COUNTRY PLANNING (SCOTLAND) ACT 1997 as amended by the PLANNING ETC. (SCOTLAND) ACT 2006

TOWN AND COUNTRY PLANNING (GENERAL DEVELOPMENT) (SCOTLAND) ORDERS

To: Mr John Templeton
per Ve-Tech Concrete Ltd
Janey Baird
Strandhead Farm
Tarbolton
KA5 5NP

With reference to your application dated **23rd June 2021** for planning permission under the above-mentioned Acts and Orders for the following development, viz:-

Erection of storage shed

at: 1 Stairgillan House B730 From Council Boundary At Stair Bridge To B743 At Carngillan Cottages Tarbolton Mauchline South Ayrshire KA5 5NN

The Council in exercise of their powers under the above-mentioned Acts and Orders hereby **refuse** planning permission for the said development.

The drawings and other documents, where relevant, which relate to this refusal can be viewed at www.south-ayrshire.gov.uk/planning/.

The reasons for the Council's decision are:

(1) That the proposed storage shed is contrary to LDP policies: Sustainable Development, Rural Housing, SPP and the Council's Planning Guidance on Rural Housing, as the development is considered to be excessive in its scale, design and massing in relation to its rural domestic setting and shall be visually prominent within the rural landscape.

List of Plans Determined:

Drawing - Reference No (or Description): Refused E(--)01

Drawing - Reference No (or Description): Refused L(-)01

Drawing - Reference No (or Description): Refused L(--)02

Drawing - Reference No (or Description): Refused L(--)03

Drawing - Reference No (or Description): Refused L(--)04

Other - Reference No (or Description): Refused PLANNING STATEMENT

The explanation for reaching this view is set out in the Report of Handling and which forms a part of the Planning Register.

Dated: 20th August 2021

.....

Julie Nicol

Service Lead – Planning and Building Standards

PLANNING SERVICE, COUNTY BUILDINGS, WELLINGTON SQUARE, AYR, KA7 1DR